

Port of London Authority Chart Correction Advice Date: 6th February, 2020



CCA No: 2020/7

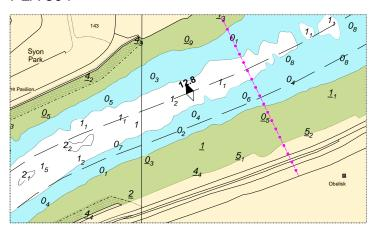
Chart: Richmond Lock to Church Ferry, Isleworth & Church Ferry, Isleworth to Brentford Quay

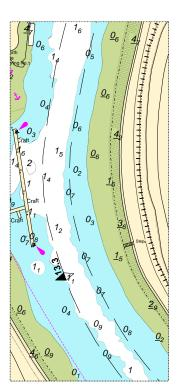
PLA Chart No. 304 HO Ref No. 113-304-087 Previous Chart Correction: 2018/5

PLA Chart No. 305 HO Ref No. 113-305-011 Previous Chart Correction: 2019/38

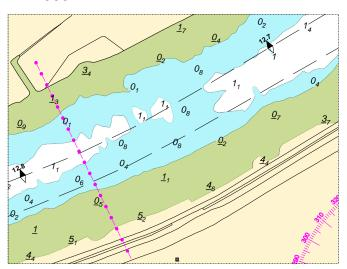
The accompanying block correction shows: Revised Depths & Contours in the Channel Syon Shoal off Old Deer Park & Channel re-alignment off Thistleworth Marine

PLA 304





PLA 305



For further information see the PLA hydrographic service website:

http://www.pla.co.uk/Safety/PLA-Hydrographic-Service-Published-Surveys

HYDROGRAPHIC SERVICE ISO FORM 425

Issue:01 Date:18/10/13 Page 1 of 1